

30 April 2024

MT CARBINE INFILL DRILLING REVEALS HIGH-GRADE ZONES IN STAGE 2 PIT

EQ Resources Ltd is a global tungsten producer with mining activities in Australia and Spain.

Highlights:

- Completed 9 holes of Infill RC Drilling at 10m spacing into the Iolanthe Vein System, confirming consistency of high-grade sections
- Individual veins ranging with true widths of 0.3-2.5m were intersected at 0.5% to 3.66% WO₃ grades
- Interpretation confirms veins are increasing in grade as Stage 2 Pit commences at the 325m level
- Shallow intercepts at Johnson Vein System (4 holes; starting 347m RL) with 11m @ 0.21% WO₃, almost double the grade compared to the current geological model on this level

EQ Resources Limited ("EQR" or "the Company") is pleased to announce the results of 13 Infill Reverse Circulation Drill holes ("RC" holes) targeted to confirm consistency of the high-grade vein systems scheduled in Stage 2 Pit.

Drilling into the Iolanthe Vein System was done on the 305-295m level and into the Johnson Vein System on the 350-340m level. This drilling program is complementary to the 2024 Diamond Drilling Campaign announced earlier in the year (see ASX announcement <u>'Major Drilling Campaign at Mt Carbine to Infill</u> <u>Underground Resources and explore Extents of known High-Grade Resources</u>' dated 30 Januray 2024).

RC DRILL HOLE SUMMARY (SIGNIFICANT RESULTS)						
Hole	Vein	From (m)	To (m)	Interval (m)	Grade (WO ₃ %)	
EQRC209	lolanthe	0	3	3	0.74	
EQRC210	lolanthe	14	20	6	0.94	
EQRC211	lolanthe	14	15	1	0.93	
EQRC212	lolanthe	15	18	3	2.00	
EQRC213	lolanthe	30	33	3	1.86	
EQRC214	lolanthe	14	15	1	1.27	
EQRC216	Johnson	6	7	1	0.69	
EQRUZIO	JUHIISUH	12	14	2	0.57	
EQRC217	Johnson	19	22	3	0.70	
EQRC218	Johnson	20	23	3	0.55	
EQRC219	lolanthe	5	7	2	0.62	
	Diantine	15	17	2	3.66	

Table 1 - Significant Zones of Mineralisation (see individual hole details in Appendix 1)



EQR's Chief Geologist, Tony Bainbridge, commented: "This area of the pit had only limited 50m spaced drilling and with the deepening of the pit, we started to see larger veins coming in and wanted to select a section to do this detailed analysis. Our team has long postulated that below the 315-325m level, the main ore body would be intercepted and it is pleasing to see these high-grade vein packages appearing at a critical time in our ramp-up. Being able to look at veining under UV light on the wall has given us all a comfort the modelling was on track, with the drilling confirming."



Fig.1 - Drone photo of pit after heavy rain when the veins are exposed; 13 RC holes drilled at 70 degress and 33m length each

At the 315-323m level the ore body changes from a thinner network of veins to more substantial veins of 50 cm or more (see Fig.2 below). Drilling into the Iolanthe Vein System, considered the strongest zone identified so far in the open pit, does not reflect the entire system but rather 1 of 4 major vein packages.

The Johnson Vein follows System а similar pattern. RC drilling was conducted on the 345m level, with significant zones at 11m @ 0.21% WO3 (which is almost double the grade compared to the current geological model, on this level). Historical drilling had indicated even higher grade zones at just 20m below (11m @ 0.68% WO₃), in line with zonation models of similar sheeted-vein tungsten deposits.

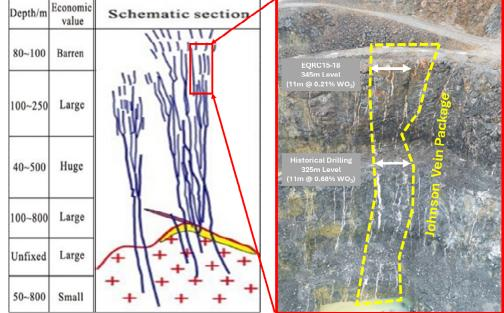
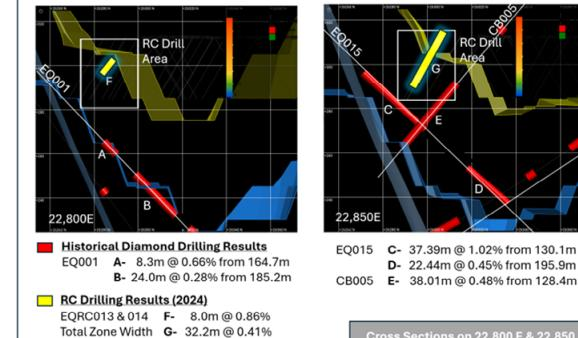


Fig.2 - Drill results and interpretation of Johnson Vein Package; Comparing with geological model for sheeted-vein tungsten deposits, left side (Source: Gu, J.Y., Morphological Zonation of Tungsten Deposits in South China)



Both the Johnson and Iolanthe Vein Systems show increasing width to the veins as they go deeper and vein grades get stronger. The overall zone narrows slightly, which is expected from the modelling. It is observed that Stage 2 Pit enters the main ore zone which has a 200m vertical extent but in many places open to depth.



Summary of Drilling Comparison (selected holes in Iolanthe Veins)



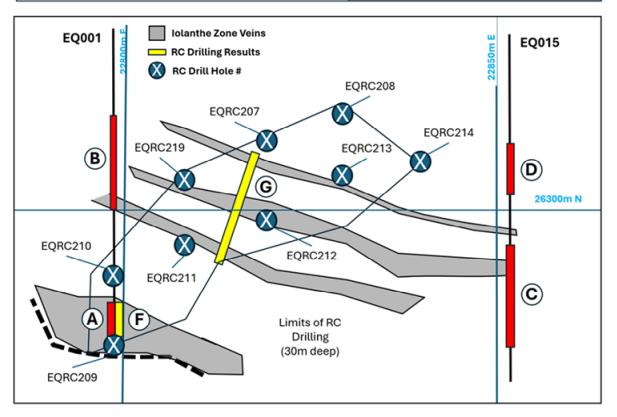


Fig.3 - Close up of RC drilling in Iolanthe Vein System showing 4 of the packages intercepted; the ore zone across these four veins in yellow is compared with historical EQR drilling on 50m centres in red



Appendix 1 – Individual Assay Results

Hole # Vein	East	North	RL	EOH	Dip	Azm (TN)	From	То	WO 3 %	Interval	Average WO ₃ %			
EQRC207							6.00	7.00	0.46	2.00	0.38			
lolanthe	22,820	26,308	304.8	33	-65	180	7.00	8.00	0.30	2.00	0.00			
							15.00	16.00	0.35	1.00	0.35			
EQRC208							7.00	8.00	0.21	1.00	0.21			
lolanthe	22,829	26,310	304.8	33	-65	180	28.00	29.00	0.13	2.00	0.32			
							29.00	30.00	0.50					
EQRC209	00.000	00.004	000.0		0.5	100	0.00	1.00	0.80					
lolanthe	22,800	26,284	306.2	33	-65	180	1.00	2.00	0.78	3.00	0.74			
							2.00 0.00	3.00	0.63	1.00	0.22			
							14.00	15.00	2.15	1.00	0.22			
							14.00	16.00	0.00					
EQRC210	22,800	26,291	305.9	33	-65	180	16.00	17.00	0.00					
lolanthe	22,000	20,201	000.0	00	-00	100	17.00	18.00	2.51	6.00	0.95			
							18.00	19.00	0.82					
							19.00	20.00	0.27					
							9.00	10.00	0.12					
EQRC211							10.00	11.00	0.00	3.00	0.10			
lolanthe	22,810	26,294	305.2	33	-65	180	11.00	12.00	0.17					
							14.00	15.00	0.93	1.00	0.93			
							2.00	3.00	0.10					
							3.00	4.00	0.17	2.00	0.14			
EQRC212	22,820	26,298	305.0	33	-65	180	15.00	16.00	3.29					
lolanthe							16.00	17.00	1.71	3.00	2.00			
							17.00	18.00	1.05					
							0.00	1.00	0.28	1.00	0.28			
							9.00	10.00	0.15	1.00	0.15			
EQRC213					-65 180		21.00	22.00	0.19	1.00	0.19			
lolanthe	22,830	26,303	304.9	33		30.00	31.00	2.50						
										31.00	32.00	0.47	3.00	1.86
							32.00	33.00	2.61					
EQRC214	22,836	26,305	304.9	33	-65	180	3.00	4.00	0.17	1.00	0.17			
lolanthe	22,030	20,305	304.9	33	-05	180	14.00	15.00	1.27	1.00	1.27			
							10.00	11.00	0.16	1.00	0.16			
EQRC215	22,957	26,378	346.5	33	-70	350	21.00	22.00	0.46	1.00	0.46			
Johnson	22,357	20,570	540.5	55	-70	000	29.00	30.00	0.44	2.00	0.38			
							30.00	31.00	0.32	2.00	0.50			
							6.00	7.00	0.69	1.00	0.69			
EQRC216	22,959	26,368	347.1	33	-70	350	12.00	13.00	0.95	2.00	0.57			
Johnson	22,000	20,000	• • • • •				13.00	14.00	0.19	2.00	0.07			
							28.00	29.00	0.45	1.00	0.44			
							11.00	12.00	0.10	2.00	0.11			
							13.00	14.00	0.11					
EQRC217							19.00	20.00	0.65					
Johnson	22,959	26,358	347.7	33	-70	170	20.00	21.00	1.06	3.00	0.70			
							21.00	22.00	0.40					
							25.00	26.00	0.12	2.00	0.13			
							27.00	28.00	0.14					
		2,957 26,349	5,349 347.6	33	-70 170		1.00	2.00	0.23	1.00	0.23			
EQRC218	22,957					170	20.00	21.00	0.13					
Johnson										21.00	22.00	1.39	3.00	0.55
							22.00	23.00	0.13					
							5.00	6.00	1.03	2.00	0.62			
EQRC219	22,810	26,302	304.7	33	-65	180	6.00	7.00	0.20					
lolanthe							15.00	16.00	6.97	2.00	3.66			
			16.00	17.00	0.35									

Note for grade control RC sampling the Company is using its own calibrated internal laboratory set up with a Thermo Scientific ARL Quant'X X-Ray Fluorescence Spectrometer that has been calibrated with official standards and has a 10% external QAQC program being applied to all assays. This machine however is not from a NATA accredited lab. See attached Table 1 from the JORC Code for full information on processing and QAQC details.
 Intervals in table represent downhole depth, not true thickness with no applied upper cut. The highlight (bold) intervals represent where King-Veins have intersected above 0,5% WO₃ grade.



Released on authority of the Board by:

Kevin MacNeill Chief Executive Officer **Further Enquiries:**

Peter Taylor **Investor Relations** 0412 036 231 peter@nwrcommunications.com.au

About the Company

EQ Resources Limited is a leading tungsten mining company dedicated to sustainable mining and processing practices. The Company is listed on the Australian Securities Exchange, with a focus on expanding its world-class tungsten assets at Mt Carbine in North Queensland (Australia) and at Barruecopardo in the Salamanca Province (Spain). The Company leverages advanced minerals processing technology and unexploited resources across multiple jurisdictions, with the aim of being a globally leading supplier of the critical mineral, tungsten. While the Company also holds gold exploration licences in New South Wales (Australia), it aims to create shareholder value through the exploration and development of its current project portfolio whilst continuing to evaluate corporate and exploration opportunities within the new economy and critical minerals sector globally.

Competent Person's Statements

EQ Resources' exploration and resource work is being managed by Mr. Tony Bainbridge, AusIMM. Mr. Bainbridge is engaged as a contractor by the Company and is not "independent" within the meaning of the Australasian Code for Reporting of Exploration Results, Mineral Resources and Ore Reserves (the JORC Code). Mr. Bainbridge has sufficient experience which is relevant to the style of mineralisation and type of deposit under consideration and to the activity which he is undertaking to qualify as a Competent Person as defined in JORC Code 2012. The technical information contained in this announcement relating exploration results are based on, and fairly represents, information compiled by Mr. Bainbridge.

Forward-looking Statements

This announcement may contain forward-looking statements. Forward-looking statements address future events and conditions and therefore involve inherent risks and uncertainties. Actual results may differ materially from those currently anticipated in such statements. Particular risks applicable to this announcement include risks associated with planned production, including the ability of the Company to achieve its targeted production outline due to regulatory, technical or economic factors. In addition, there are risks associated with estimates of resources, and there is no guarantee that a resource will have demonstrated economic viability as necessary to be classified as a reserve. There is no guarantee that additional exploration work will result in significant increases to resource estimates. Neither the Australian Securities Exchange nor its Regulation Services Provider (as that term is defined in policies of the Australian Securities Exchange) accepts responsibility for the adequacy or accuracy of this announcement.







JORC Table 1 - Exploration Results

Section 1 - Sampling Techniques and Data

Criteria	Explanation	Commentary
Sampling techniques	Nature and quality of sampling (e.g. cut channels, random chips, or specific specialised industry standard measurement tools appropriate to the minerals under investigation, such as down hole gamma sondes, or handheld XRF instruments, etc.). These examples should not be taken as limiting the broad meaning of sampling. Include reference to measures taken to ensure sample representivity and the appropriate calibration of any measurement tools or systems used. Aspects of the determination of mineralisation that are Material to the Public Report. In cases where 'industry standard' work has been done this would be relatively simple (e.g. 'reverse circulation drilling was used to obtain 1 m samples from which 3 kg was pulverised to produce a 30 g charge for fire assay'). In other cases, more explanation may be required, such as where there is coarse gold that has inherent sampling problems. Unusual commodities or mineralisation types (e.g. submarine nodules) may warrant disclosure of detailed information.	 Sampling was taken from a cyclone mounted on the side of the RC rig which provides a continuous split as the sample is taken. The sample locations were marked out using DGPS locator staff and sampling was taken as channel continuous sample of outcrop. The samples each represent 1m of drilling and generally weigh 5 kg of material that is P90 of -5mm. Between samples the hole is flushed with air between samples to avoid contamination between zones. A sieve is used to fill a sample tray with each trip tray box representing 1m. These chip trays are used to log the hole and are examined under blue light to see the presence of scheelite. The entire sample size is split down to 500gm charge which is then pulverized to 75 micron before 200gm is split into making up the representative sample.
Drilling techniques	Drill type (e.g. core, reverse circulation, open- hole hammer, rotary air blast, auger, Bangka, sonic, etc.) and details (e.g. core diameter, triple or standard tube, depth of diamond tails, face-sampling bit or other type, whether core is oriented and if so, by what method, etc.).	Reverse Circulation Drilling.
Drill sample recovery	 Method of recording and assessing core and chip sample recoveries and results assessed. Measures taken to maximise sample recovery and ensure representative nature of the samples. Whether a relationship exists between sample recovery and grade and whether sample bias may have occurred due to preferential loss/gain of fine/coarse material. 	The samples were recorded on the maps and also on the digital survey instrument (Texas DGPS).There does not appear to be any link between sample recovery and grade.
Logging	 Whether core and chip samples have been geologically and geotechnically logged to a level of detail to support appropriate Mineral Resource estimation, mining studies and metallurgical studies. Whether logging is qualitative or quantitative in nature. Core (or costean, channel, etc.) photography. The total length and percentage of the relevant intersections logged. 	Mapping occurred on floor bench outcrop and was mapped for alteration, geology, mineralisation and structure. The veins shown were measured for strike and continuity.





Criteria	Explanation	Commentary
Sub-sampling techniques and sample preparation	 If core, whether cut or sawn and whether quarter, half or all core taken. If non-core, whether riffled, tube sampled, rotary split, etc. and whether sampled wet or dry. For all sample types, the nature, quality and appropriateness of the sample preparation technique. Quality control procedures adopted for all subsampling stages to maximise representivity of samples. Measures taken to ensure that the sampling is representative of the in situ material collected, including for instance results for field duplicate/second-half sampling. Whether sample sizes are appropriate to the grain size of the material being sampled. 	The 5kg samples were crushed in Jaw initially and split at <5mm to get down to 1kg. Finer crushing then occurred until we could achieve a representative 500gm sample. This was pulverized in LM2 grinder and a subset of - 200mesh powder of 200gm was split off. Approximately 10grams of this fine powder was then taken for assay internally using our own XRF analysis machine using full QAQC protocols.
Quality of assay data and laboratory tests	 The nature, quality and appropriateness of the assaying and laboratory procedures used and whether the technique is considered partial or total. For geophysical tools, spectrometers, handheld XRF instruments, etc., the parameters used in determining the analysis including instrument make and model, reading times, calibrations factors applied and their derivation, etc. Nature of quality control procedures adopted (e.g. standards, blanks, duplicates, external laboratory checks) and whether acceptable levels of accuracy (i.e. lack of bias) and precision have been established. 	The sample assay was taken with 10% of the samples in the batch were standards with known tungsten / Arsenic values. A further 10% blanks was inserted to ensure there was no carryover of sample nor any variance in the drift curve for the Thermofisher XRF machine.
Verification of sampling and assaying	The verification of significant intersections by either independent or alternative company personnel. The use of twinned holes. Documentation of primary data, data entry procedures, data verification, data storage (physical and electronic) protocols. Discuss any adjustment to assay data	Sampling was undertaken by Site Geological Team under the supervision of Tony Bainbridge chief geologists who has 42 years of experience in mining and exploration. The samples and methodology for these samples was also supervised by Tony Bainbridge as QP for the Mt Carbine Project. It can be verified the custody of the sample and that all QAQC was checked before these results have been reported here.
Location of data points	Accuracy and quality of surveys used to locate drill holes (collar and down-hole surveys), trenches, mine workings and other locations used in Mineral Resource estimation. Specification of the grid system used. Quality and adequacy of topographic control.	The samples collected are representative and our QAQC sampling in comparison to ALS laboratories in Brisbane Australia resides with 2% of their results during checks. A calibration curve is regularly checked for consistency in our XRF machine.
Data spacing and distribution	 Data spacing for reporting of Exploration Results. Whether the data spacing and distribution is sufficient to establish the degree of geological and grade continuity appropriate for the Mineral Resource and Ore Reserve estimation procedure(s) and classifications applied. Whether sample compositing has been applied. 	RC hole locations are shown in Figure 3 and detailed in Appendix 1. Spacing is considered sufficient to establish geological and grade continuity. No composites were used.



Criteria	Explanation	Commentary
Orientation of data in relation to geological structure	Whether the orientation of sampling achieves unbiased sampling of possible structures and the extent to which this is known, considering the deposit type. If the relationship between the drilling orientation and the orientation of key mineralised structures is considered to have introduced a sampling bias, this should be assessed and reported if material.	All RC Holes are taken at a 65-70 degree dip with both dip and direction surveyed accurately. The veining in the pit is dominantly vertical and the high angle to the veins needs to be calculated in the estimations of zones.
Sample security	The measures taken to ensure sample security.	The sample is taken to the Company's internal laboratory on the same day as taken. The lab has a perimeter fence and secured during the night.
Audits or reviews	The results of any audits or reviews of sampling techniques and data.	No audit of the sampling has as yet been undertaken and it is planned to drill shallow percussion holes to validate this trench result.

Section 2 - Reporting of Exploration Results

(Criteria listed in the preceding section also apply to this section.)

Criteria	Explanation	Commentary
Mineral tenement and land tenure status	 Type, reference name/number, location and ownership including agreements or material issues with third parties such as joint ventures, partnerships, overriding royalties, native title interests, historical sites, wilderness or national park and environmental settings. The security of the tenure held at the time of reporting along with any known impediments to obtaining a licence to operate in the area. 	The resource estimates reported herein are all within Mining Leases 4867 (358.5ha, expiry 31-07-2048) and 4919 (7.891ha, expiry 31-08-2049), held by Mt Carbine Quarries Pty Ltd. The Mining Leases lie within Brooklyn Grazing Homestead Perpetual Lease. Native Title has been extinguished in the Mining Leases by Deed of Grant.
Exploration done by other parties	Acknowledgment and appraisal of exploration by other parties.	 No previous examination of these results have been reported. Historical (1974-1987) mine records: A nearly complete record of mine production, including amounts of mined rock consigned to the LGS has been compiled using published and unpublished archives, including reporting for State Royalty returns.
Geology	Deposit type, geological setting and style of mineralisation.	The DepositThe Mt Carbine tungsten deposit is a sheeted quartzvein deposit. Many sub-parallel, sub-vertical quartzveins have been deposited in fractures developedin the host rocks metasediments in a zone thatdrilling and mapping of historical surface workingshave shown to be approximately 300m wide and atleast 1.4km long, trending at about 315 degrees.Grade VariationSampling, drill core logging, geostatistical analysis ofdrill core assay data and mapping of the open pithave determined that all the material mined duringthe previous operation was mineralised to some





Criteria	Explanation	Commentary
		extent and that the mineralogy of the deposit was uniform. There is little doubt that the mineralogy of the stockpile material is identical to that mined and processed. The material in the stockpile comprises a single formation, the result of the alteration of Siluro-Devonian meta-sedimentary host rocks (Forsythe and Higgins, 1990). The amount of quartz veining varies within the mineralised zone and previous mining and exploration have been concentrated at the south- eastern end of the mineralised zone. It is well understood that there are high-grade zones within the mineralisation in this part of the deposit and that the higher-grade zones are surrounded by lower grade mineralisation. Interpretation of recent drilling suggests that the main high-grade zone may plunge to the north of the present open pit. The previous mine assumption that quartz vein abundance is directly correlated with grade is not supported by an independent review of quartz vein abundance and grade.
Drill hole Information	A summary of all information material to the understanding of the exploration results including a tabulation of the following information for all Material drill holes: easting and northing of the drill hole collar elevation or RL (Reduced Level - elevation above sea level in metres) of the drill hole collar dip and azimuth of the hole down hole length and interception depth hole length. If the exclusion of this information is justified on the basis that the information is not Material and this exclusion does not detract from the understanding of the report, the Competent Person should clearly explain why this is the case	See Appendix 1.
Data aggregation methods	 In reporting Exploration Results, weighting averaging techniques, maximum and/or minimum grade truncations (e.g. cutting of high grades) and cut-off grades are usually Material and should be stated. Where aggregate intercepts incorporate short lengths of high grade results and longer lengths of low grade results, the procedure used for such aggregation should be stated and some typical examples of such aggregations should be shown in detail. The assumptions used for any reporting of metal equivalent values should be clearly stated 	The samples have been composited on a weighted average for the distance of each sample. No cut off grades were used.



Criteria	Explanation	Commentary
Relationship between mineralisation widths and intercept length	 These relationships are particularly important in the reporting of Exploration Results. If the geometry of the mineralisation with respect to the drill hole angle is known, its nature should be reported. If it is not known and only the down hole lengths are reported, there should be a clear statement to this effect (e.g. 'down hole length, true width not known'). 	As the drilling is mainly at 65 degrees and the veins intersected are dominantly vertical it is necessary that the reader of such results understand they are not true widths reported but rather downhole intercepts which are taken into account in the modelling and resource reporting information provided.
Diagrams	Appropriate maps and sections (with scales) and tabulations of intercepts should be included for any significant discovery being reported These should include, but not be limited to a plan view of drill hole collar locations and appropriate sectional views.	Sample locations are shown in Figure 3.
Balanced reporting	Where comprehensive reporting of all Exploration Results is not practicable, representative reporting of both low and high grades and/or widths should be practiced to avoid misleading reporting of Exploration Results.	The results of all the drilling at Mt Carbine had at one point or another been reported in the public forum and readers are asked to review these press releases for context. The immediately adjacent hole to this drilling is shown on the sections etc.All sample results collected have been reported including high and low intervals.
Other substantive exploration data	Other exploration data, if meaningful and material, should be reported including (but not limited to): geological observations; geophysical survey results; geochemical survey results; bulk samples - size and method of treatment; metallurgical test results; bulk density, groundwater, geotechnical and rock characteristics; potential deleterious or contaminating substances.	N/A
Further work	The nature and scale of planned further work (e.g. tests for lateral extensions or depth extensions or large-scale step-out drilling). Diagrams clearly highlighting the areas of possible extensions, including the main geological interpretations and future drilling areas, provided this information is not commercially sensitive.	The company plans to continue to drill using an RC rig on a 10 x 10m pattern for grade control. All holes are at 65 degree dips.